

Finding my Food: Agriculture Fish and Food in BC

Middle/Secondary


Name: <u>Instructions:</u>	
Complete this handout using the Agriculture, Fish and Food in BC Map.	
[A] - Fill in the Blanks:	
#1 - The Fraser River runs from the city of Vancouver to the city of	
#2 - The most northern city where beef is grown is called	
#3 - What % of land in BC in suitable for agriculture?	

#4 - Which lake is surrounded by the most Apple Orchards?




#5 - In the Georgia Strait, you will find:	/
, and	
#6 - Two provincial symbols included on this map are and	,
#7 - The three commodities grown in Bella Coola are:	
[C] - Answer in complete sentences:	
#1 - Why is it important for students to know what kinds of grown locally?	commodities are
#2 - How can students help keep BC's farming and agricultur	e industry strong?
	ALTO
	(Eug)

[B] - True or	r False:
	#1 - Most greenhouse vegetables are grown in Northern BC because ther is perfect for growing under glass.
# lakes and rive	#2 - In Golden, BC they do a lot of Fish Farming in their numerous ers.
	#3 - Most agriculture happens in the Southern part of the province ne perfect soil, climate, and access to water.
#	‡4 - They fish for salmon in Salmon Arm.
# surrounded b	#5 - There is not much farming happening in Revelstoke since it is y mountains.
	#6 - Beef cattle are raised mainly in the interior because it is rich in hrublands, woodlands, wetlands, and deserts that are grazed by



[D] - Sketching


#1 - Out of all the commodities grown in BC, what are your favourite four to eat? Draw and Label below.



1. _____ 2. ____ 3. ___ 4. ____



#2 - If you were to only eat foods grown in your city and in the two cities nearest to your city, what would your daily meals look like? Draw and Label in the plates below.



Dinner: